


ZOOM MEETING INFO AND TIPS

- MyWRA will be recording this meeting and posting it on our project webpage. If you do not wish to be recorded during the meeting, please turn off your microphone and camera.
- Zoom controls are available at the bottom of your screen. Clicking on these symbols activates different features.
- Use raise hand function (dial 9 followed by 6 if joining by phone) and wait to be called upon before asking your question or providing comment.
- We want to ensure that this conversation is a pleasant experience for all. Please remain muted during the presentation to avoid background noise.



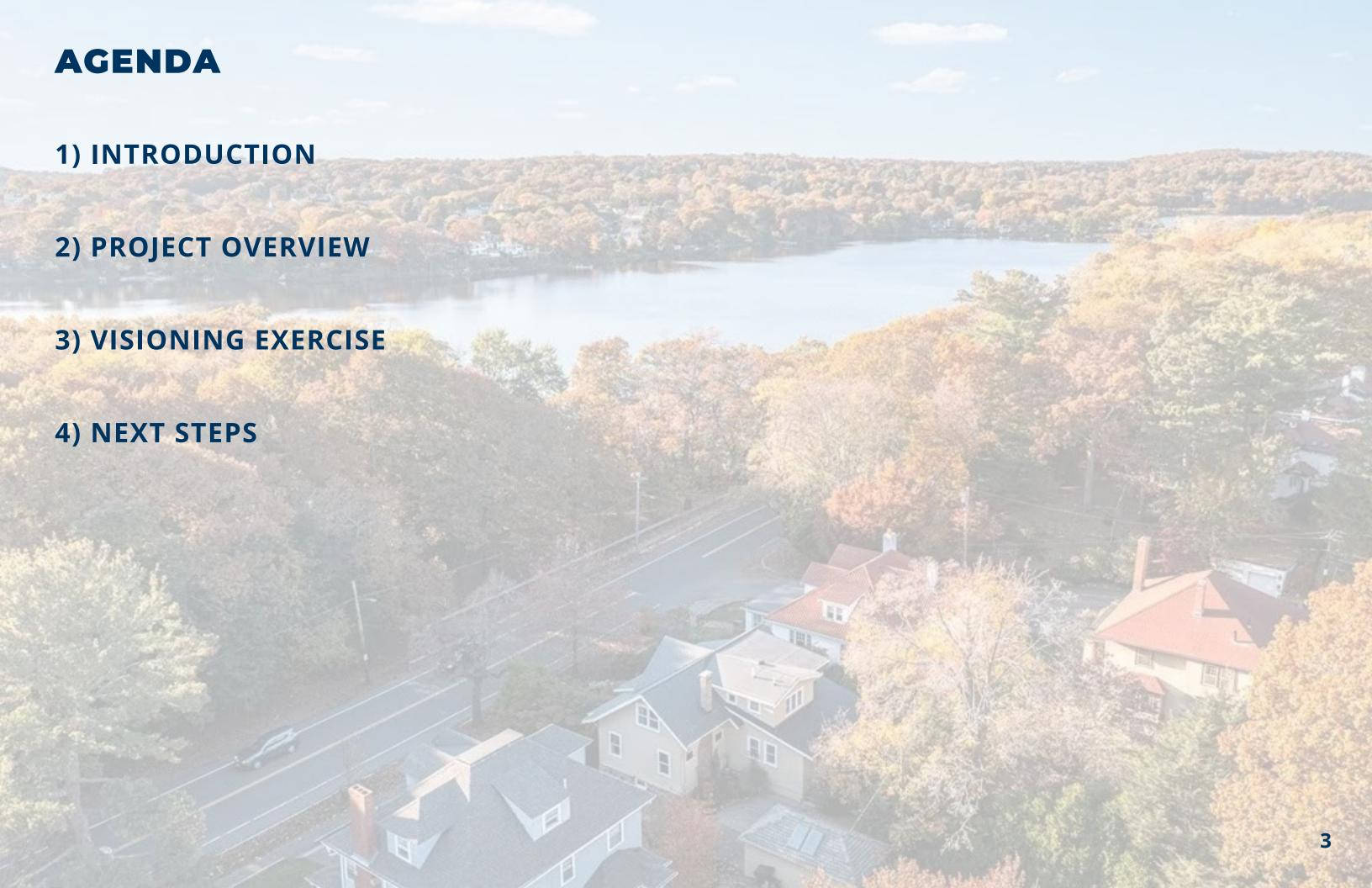
Mute or unmute



Raise hand to get in line to ask a question of provide comment



Turn Video On or Off





MYSTIC RIVER WATERSHED ASSOCIATION

OUR MISSION

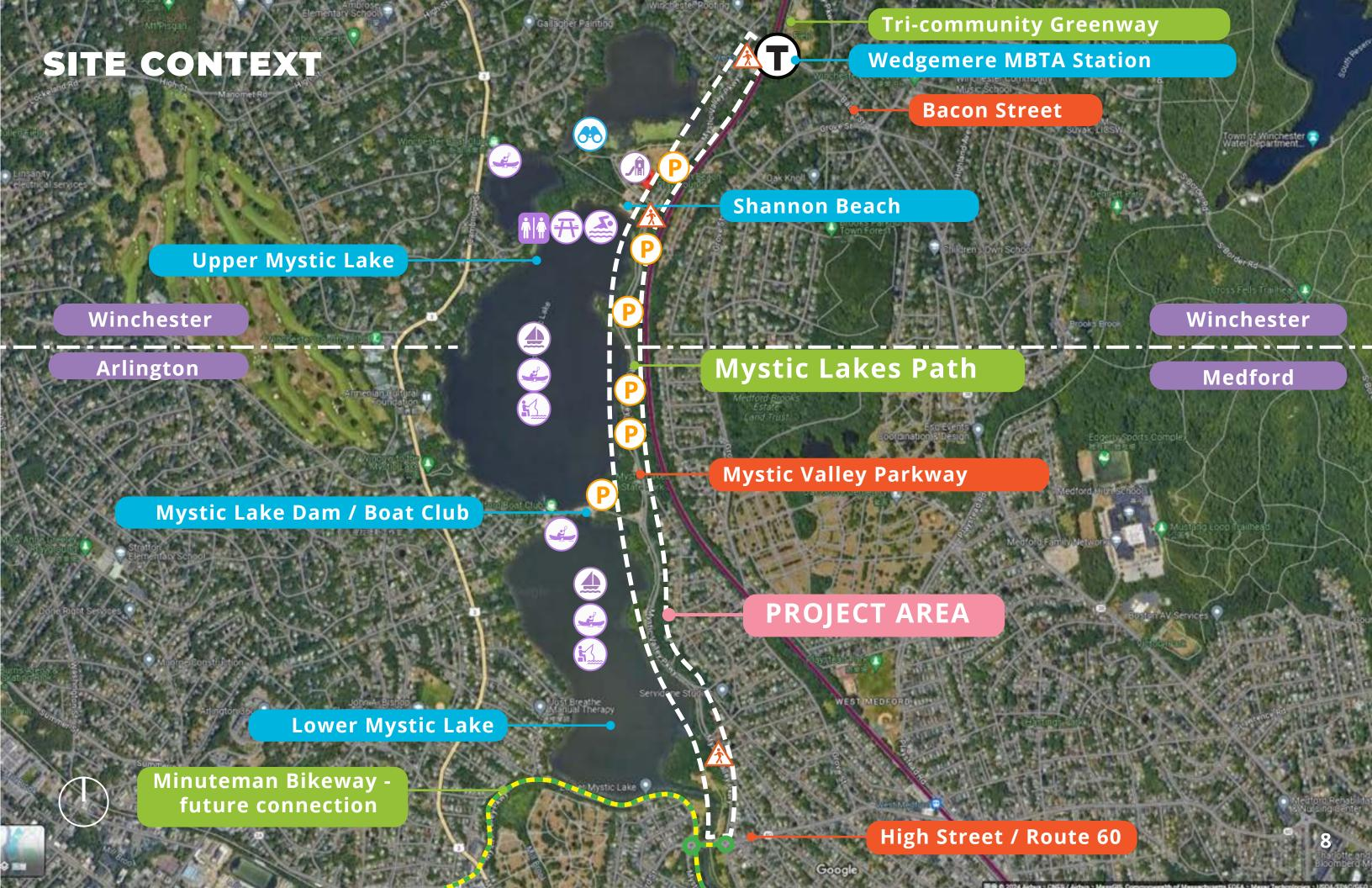
To protect and restore the Mystic River and its tributaries.

MYSTIC GREENWAYS VISION

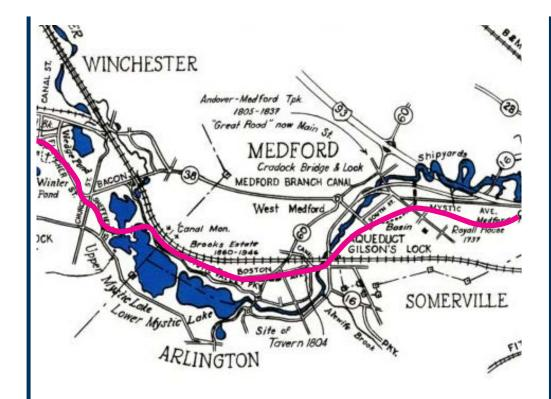
Connecting 25 miles of path, improve hundreds of acres of parklands and engage thousands of community members from Mystic Lakes to the Boston Harbor.








CULTURAL RESOURCES









MYSTIC VALLEY PARKWAY

MYSTIC DAM

1803 - 1852

MIDDLESEX CANAL

1896, by Olmsted Brothers 1865

PROJECT SCOPE

- Advance the development of a 2-mile shared use path along Mystic Lakes
- Enhance its quality, use and ecological value

PROJECT GOALS

- Improve safety & accessibility
- Enhance recreational experience
- Improve ecological health of the Mystic Lakes
- Promote active transportation within Mystic River Reservation Path network

PROJECT FUNDING

- Masstrails
- The Lawrence and Lillian Solomon Foundation

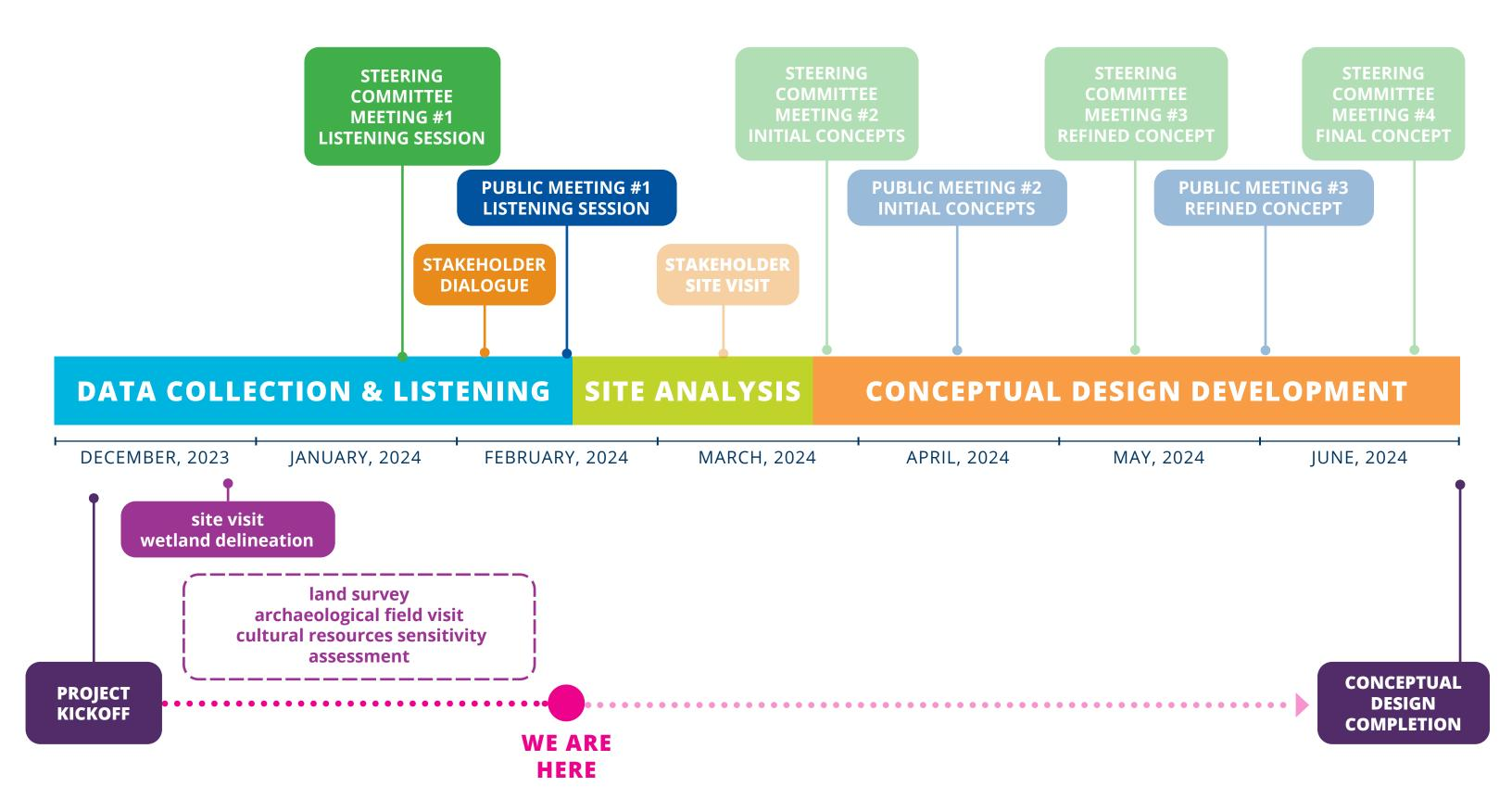
WHAT IS INCLUDED

- Land Survey
- Cultural Resources Assessment
- Ecological Resources Assessment
- Traffic Count and Analysis
- Conceptual Design for
 - Shared-use Path and Parkway Alignment
 - Parking Areas
 - Crossings
 - Stormwater Management,
 - Site Amenities: Overlook, Seating Areas, and Kayak Launch, etc.
 - Surface Type

WHAT IS NOT INCLUDED

- Construction-Level Design
- Permitting and Construction
- Site Area Beyond the Path
- Parking Management

SCHEDULE & PROCESS





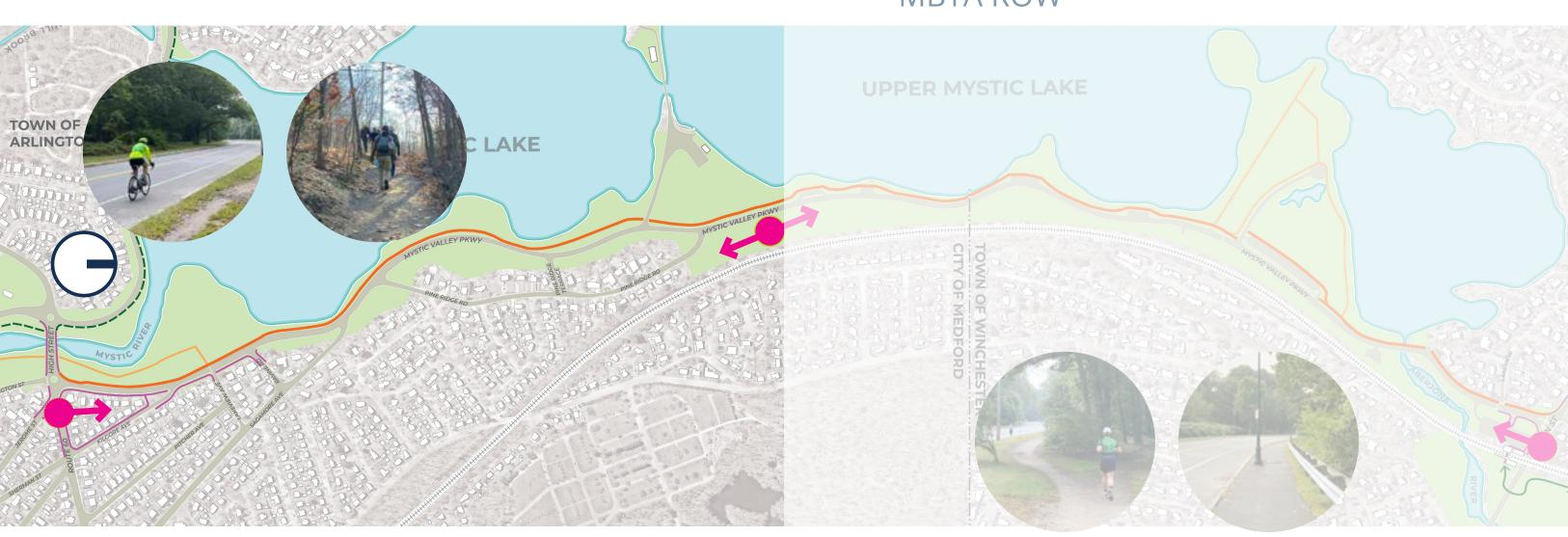


SOUTH PATH CHARACTER

- Dirt/granular path
- Limited curb along Parkway
- Street parking to the south
- Street lighting on utility pole
- Stormwater sheet flow toward Mystic lakes
- Residential abutter

NORTH PATH CHARACTER

- Paved path at roadway level
- Curb on both sides of Parkway
- Multiple parking lots
- DCR standard Parkway street lighting
- Stormwater drainage system
- MBTA ROW

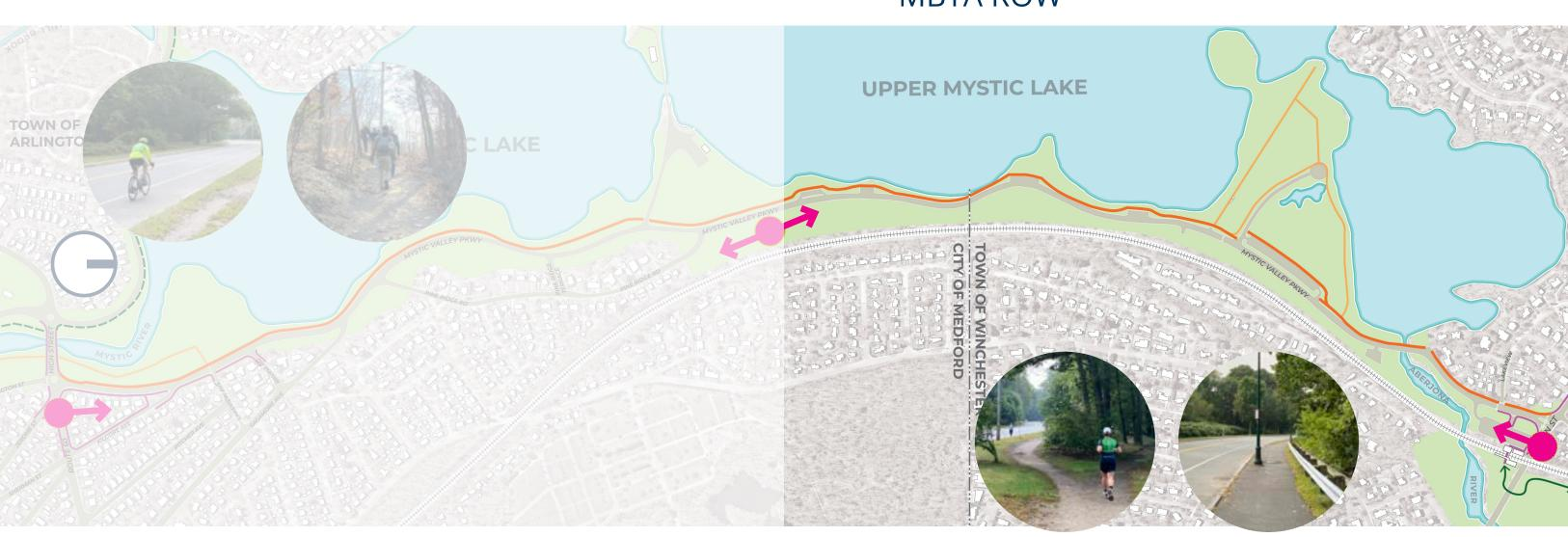


SOUTH PATH CHARACTER

- Dirt/granular path
- Limited curb along Parkway
- Street parking to the south
- Street lighting on utility pole
- Stormwater sheet flow toward Mystic lakes
- Residential abutter

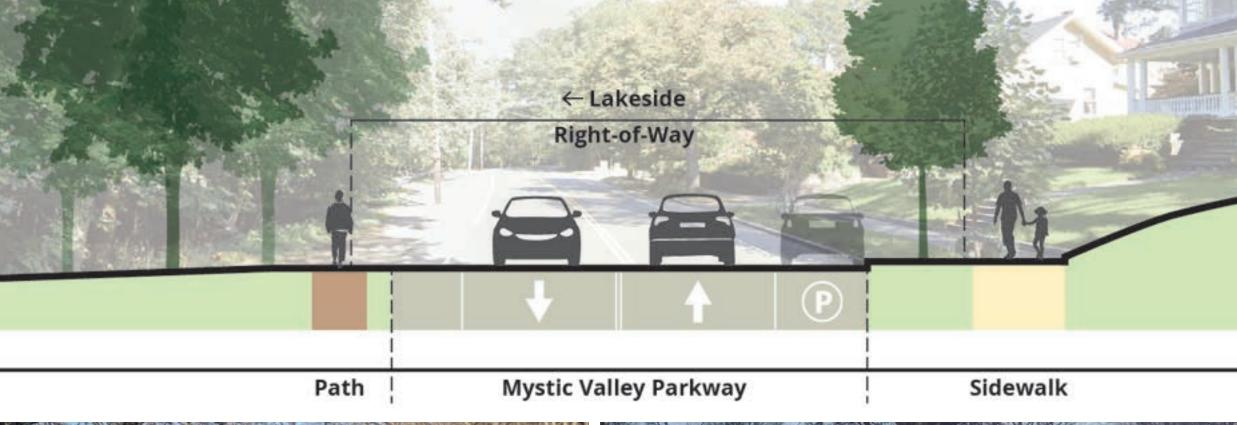
NORTH PATH CHARACTER

- Paved path at roadway level
- Curb on both sides of Parkway
- Multiple parking lots
- DCR standard Parkway street lighting
- Stormwater drainage system
- MBTA ROW





- Path at roadway level
- Buffer between path and roadway
- Buffer between path and lake
- Stormwater runoff toward the lake
- Parking on street at eastern side



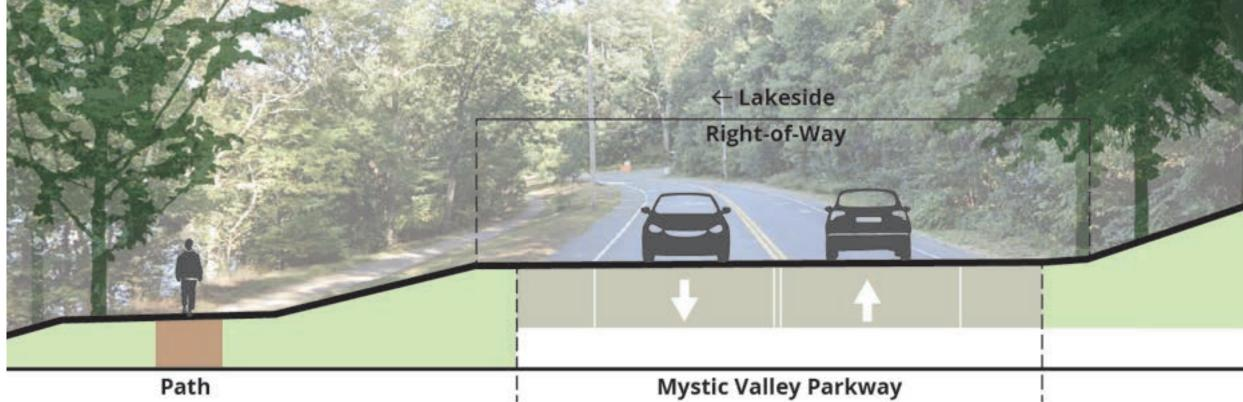







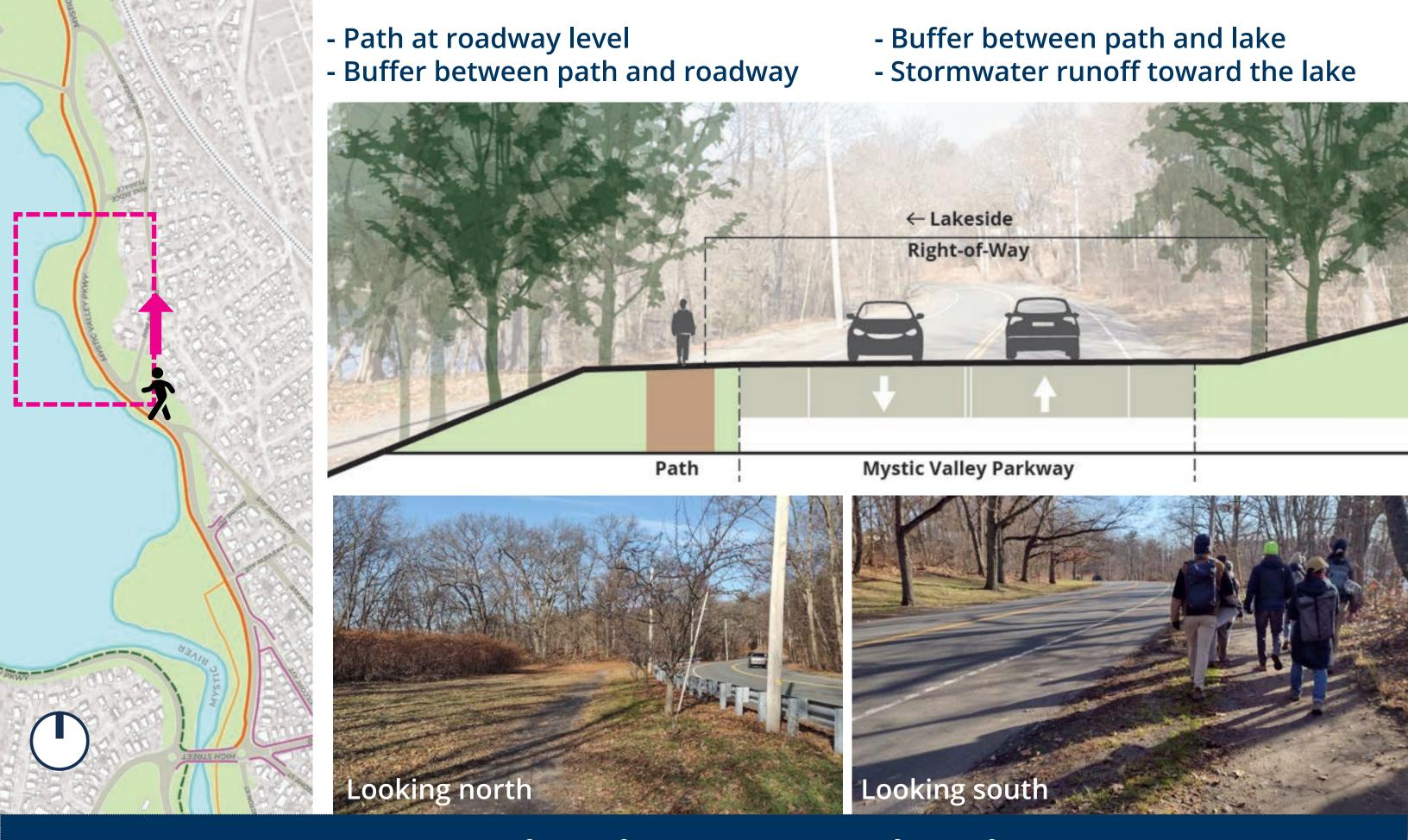
- Path below roadway level
- Sloped buffer between path and roadway

- Steep slope between path and lake
- Stormwater runoff toward the lake







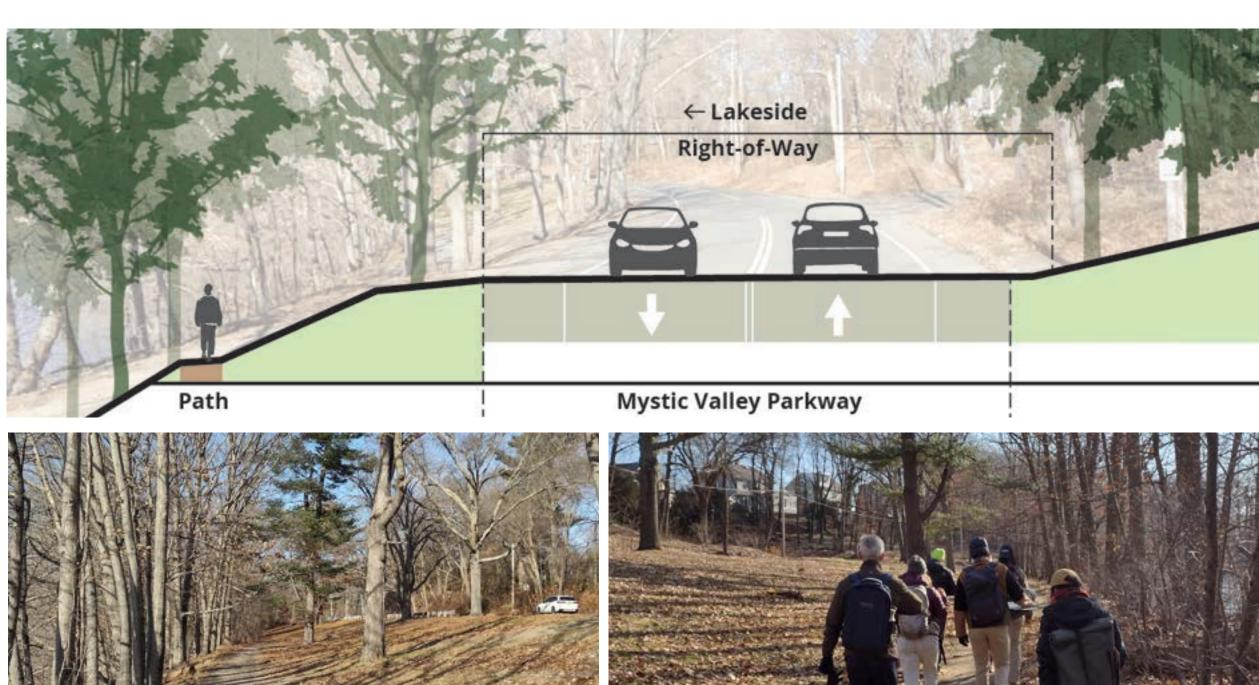


- - Path below roadway level

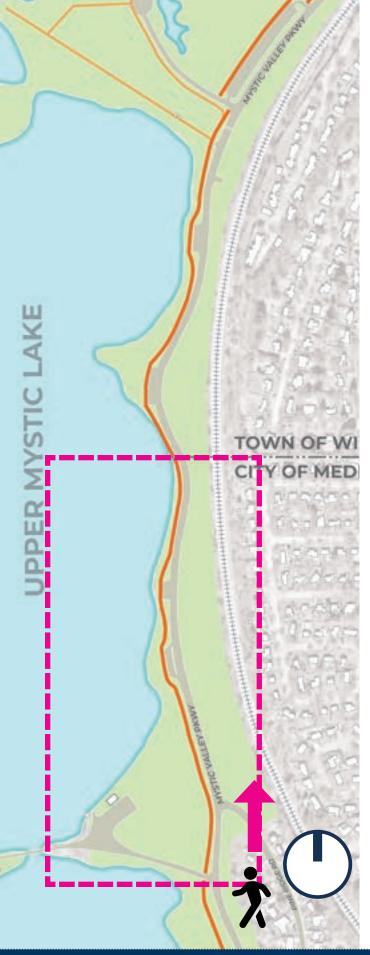
Looking nortl

- Sloped buffer between path and roadway

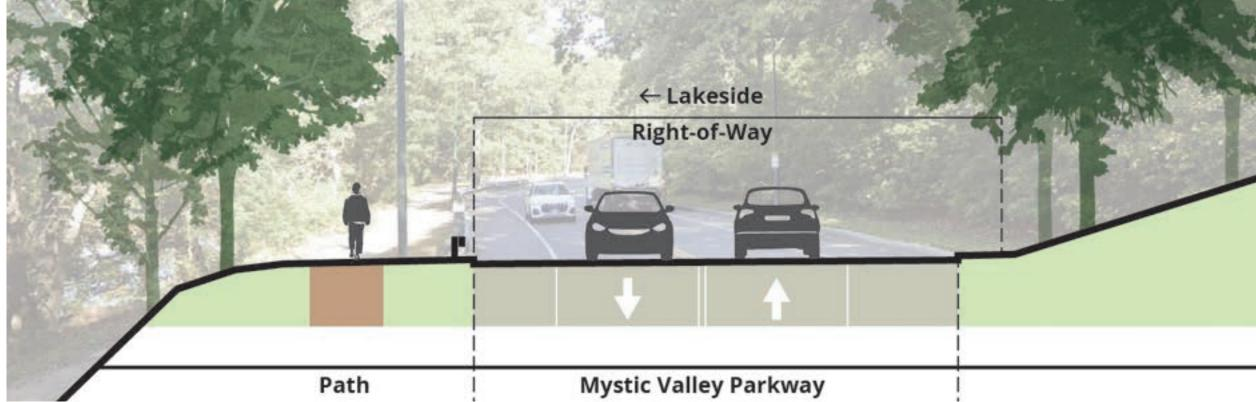
- Steep slope between path and lake
- Stormwater runoff toward the lake




Looking south

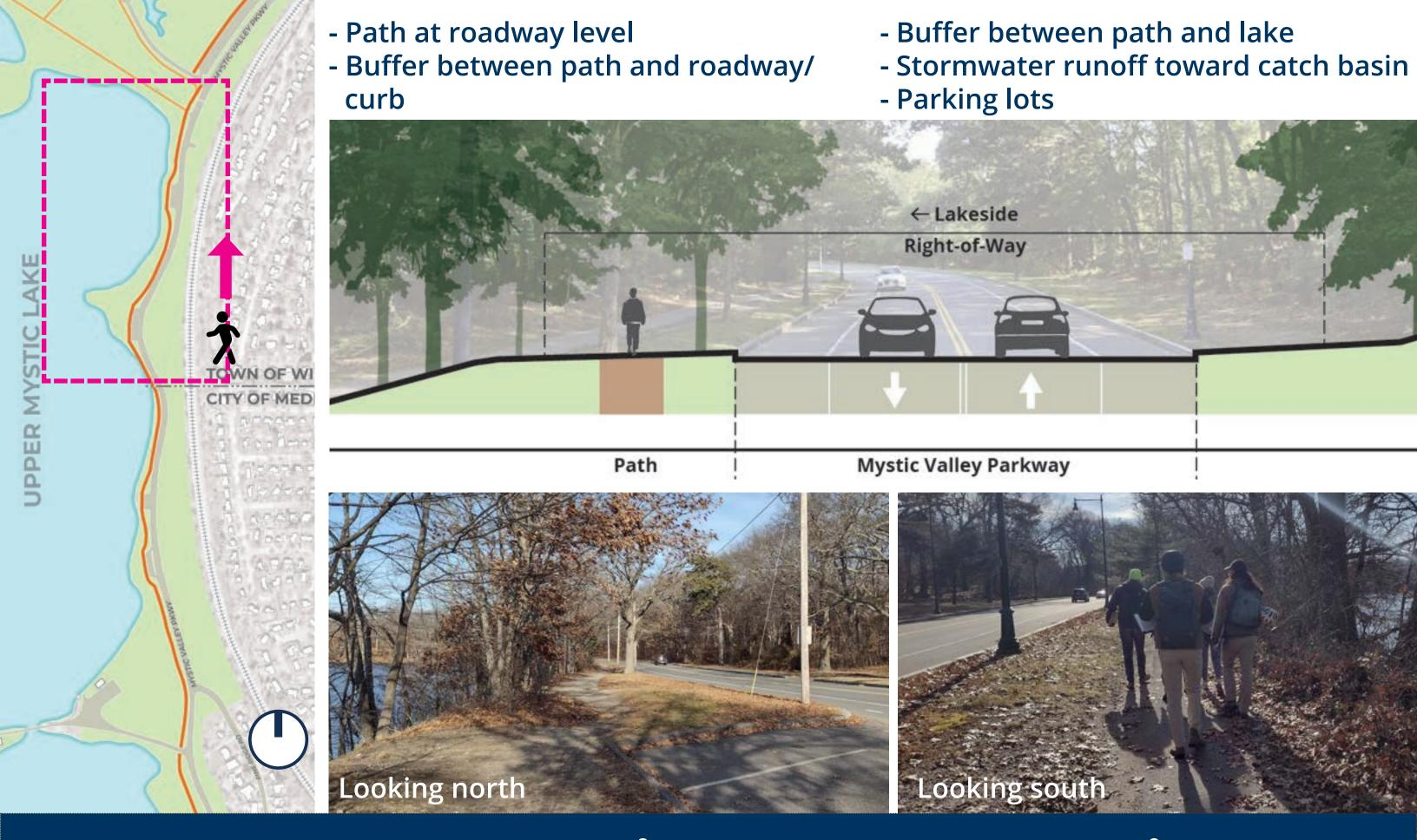


- Path at roadway level
- Buffer between path and roadway
- Buffer between path and lake
- Stormwater runoff toward catch basin
- Parking lots



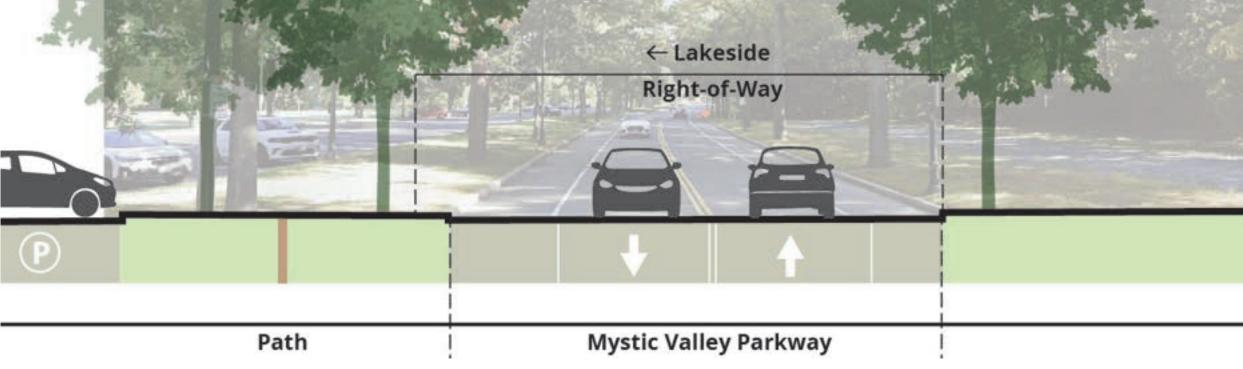








- Path at roadway level
- Buffer between path and roadway/ curb
- Paved path to the west of the parking lot
- Stormwater runoff toward catch basin
- Parking lot

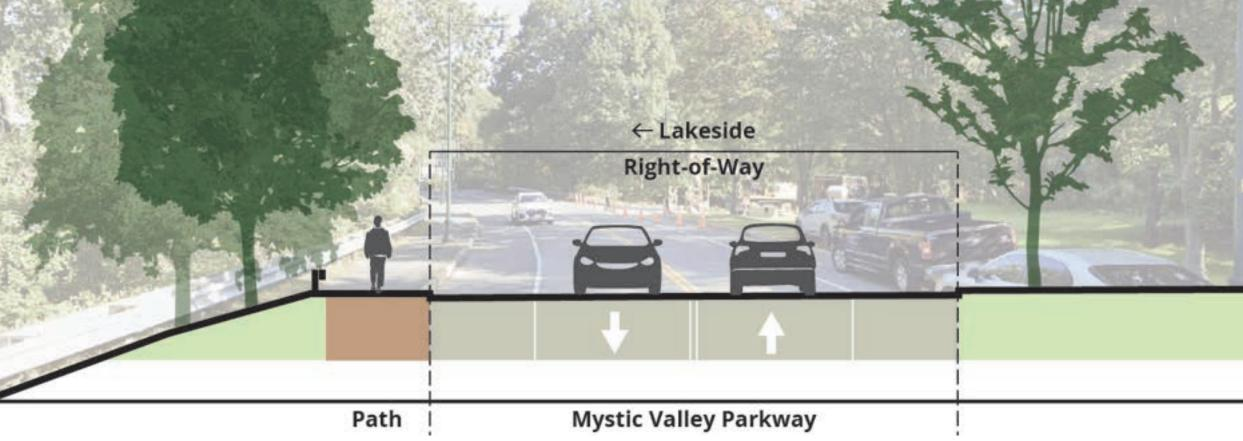









- Path at roadway level
- No buffer between path and roadway
- Steep slope between path and lake
- Stormwater runoff toward catch basin





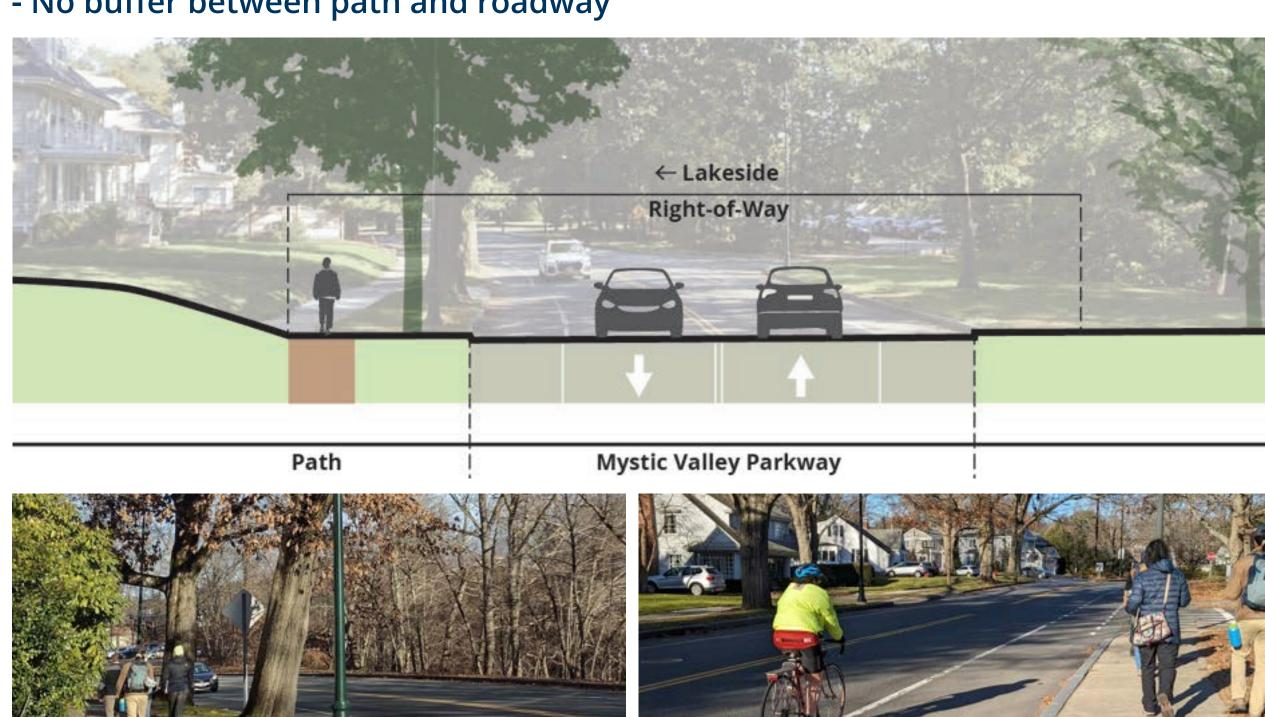




- Path at roadway level

Looking north

- No buffer between path and roadway
- Stormwater runoff toward catch basin



Looking north

VISIONING EXERCISE



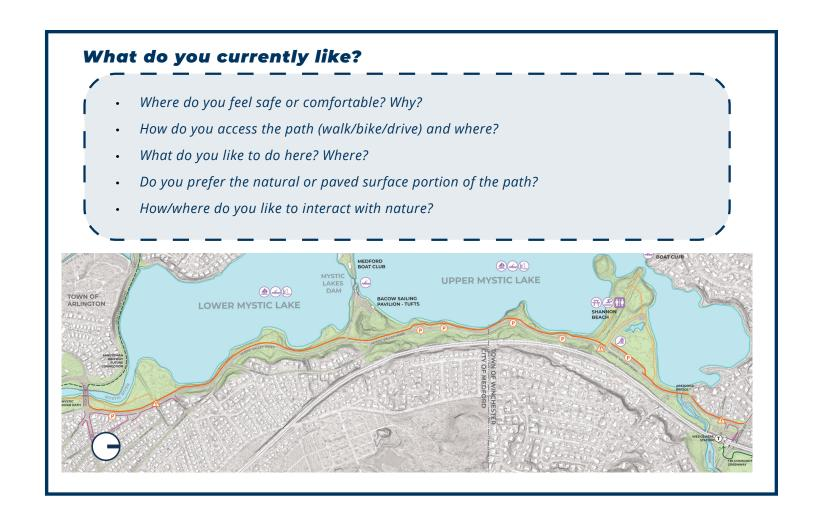
VISIONING EXERCISE INSTRUCTIONS

Four Questions will appear on Zoom about the Project Area

- 1) What do you currently like?
- 2) What do you currently not like?
- 3) What would you like to see that currently does not exist?
- 4) What do you think we should avoid?

Tips

- Try to answer the question at-hand!
- Helpful information will be shared for each question
- Take time to answer questions fully before saving response
- Backup writing device
- Additional ways to submit responses will be shared



1) What do you currently like?

- Where do you feel safe or comfortable? Why?
- How do you access the path (walk/bike/drive) and where?
- What do you like to do here? Where?
- Do you prefer the natural or paved surface portion of the path?
- How/where do you like to interact with nature?



2) What do you currently not like?

- Where do you feel unsafe or uncomfortable? Why?
- Do you have any difficulty accessing the project area? Why?
- What experiences prevent you from enjoying certain activities?

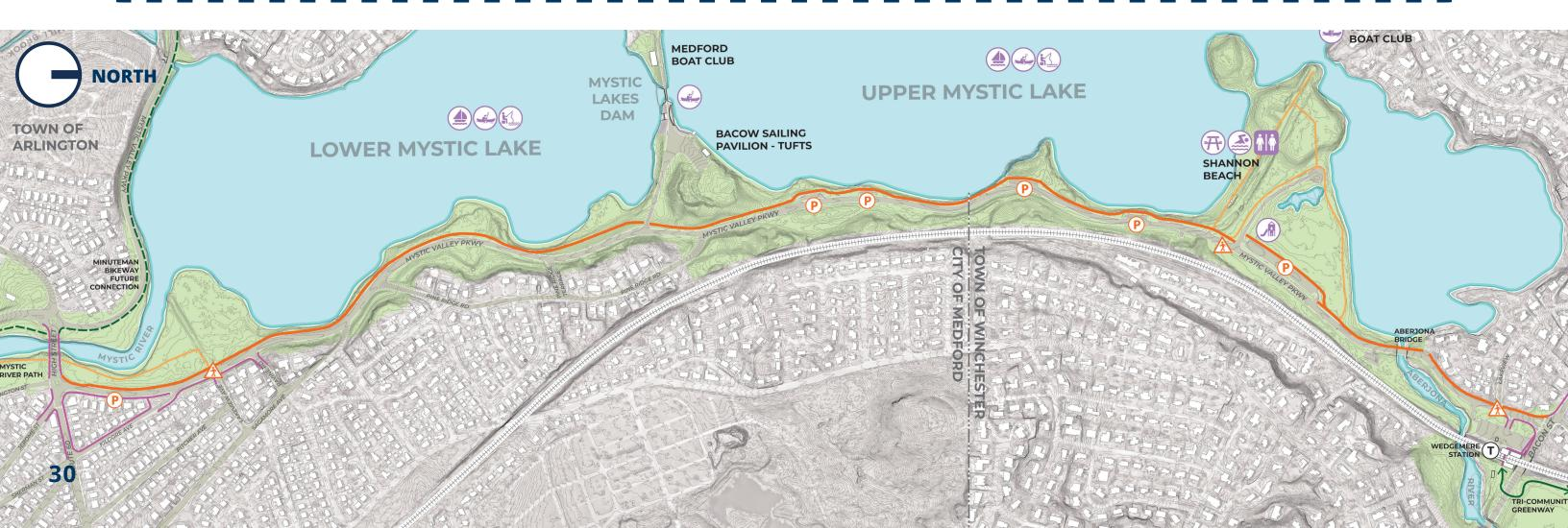
- Are there any amenities in the project area that you feel aren't utilized?
- Do you dislike either the natural or paved surface portion of the path?
- Where do you feel disconnected from nature?



3) What would you like to see that currently does not exist?

- What features would make you feel safer and more comfortable? Why?
- Where would you like to see more crossings to access the path?
- What new features could help support the activities you like to do?

- What natural and environmental qualities could use improvements?
- What features could help you interact with nature more?
- What features could enhance the natural beauty of the site?



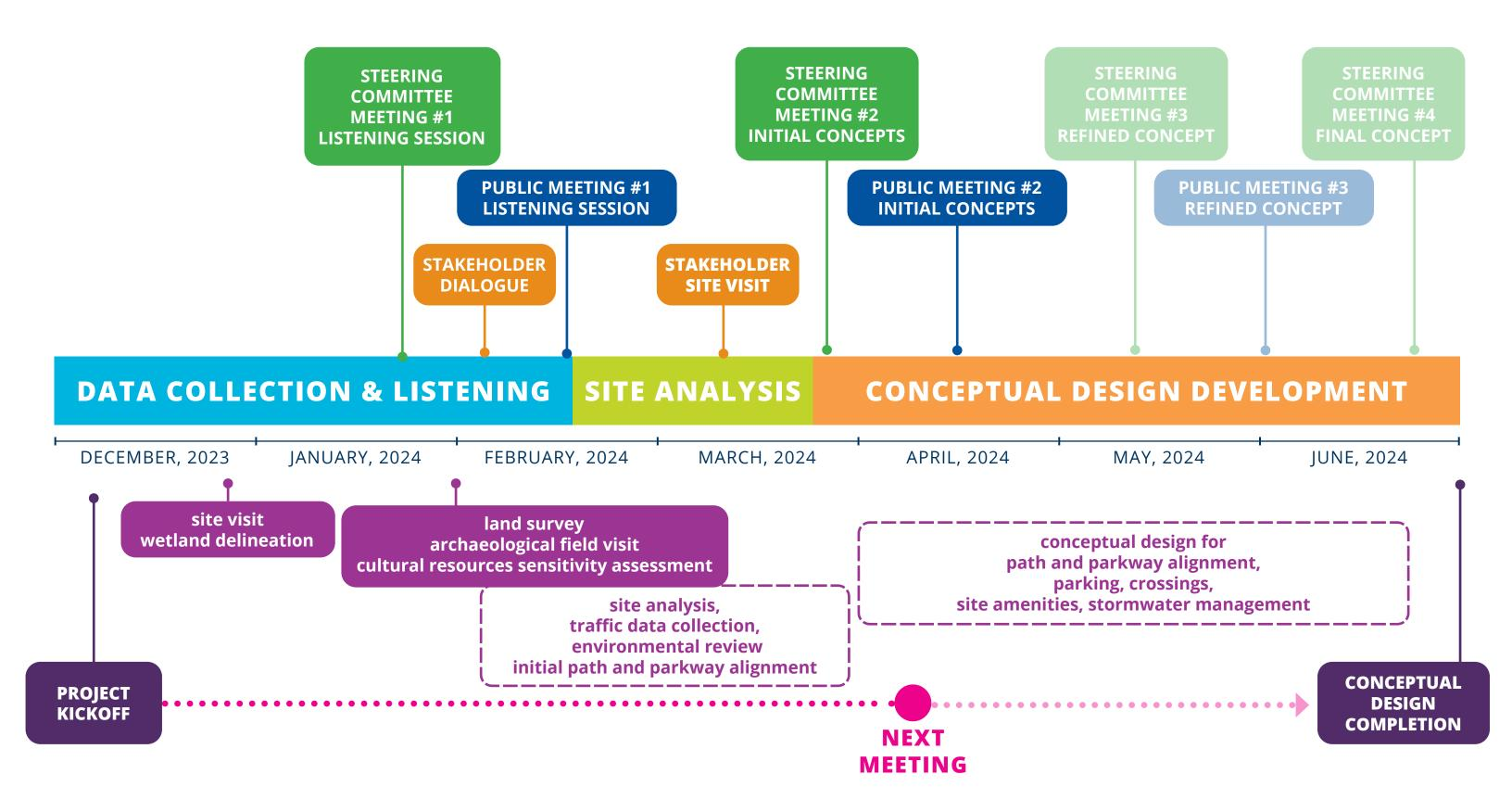
4) What do you think we should avoid?

- What features should we avoid to improve safety?
- What features would impede access to the path?
- What surface type for the path would make you feel less comfortable while recreating?
- What features would obstruct the natural beauty of the site?
- What features would prevent you from being able to enjoy nature?






LOOKING AHEAD SCHEDULE





Q&A / DISCUSSION


- Zoom controls are available at the bottom of your screen. Clicking on these symbols activates different features.
- Use "Raise Hand" function (dial 9 followed by 6 if joining by phone) and wait to be called upon before asking your question or providing comment.



Mute or unmute



Raise hand to get in line to ask a question of provide comment



Turn Video On or Off

