

# SHAKER GLEN EXTENSION ECOLOGICAL RESTORATION











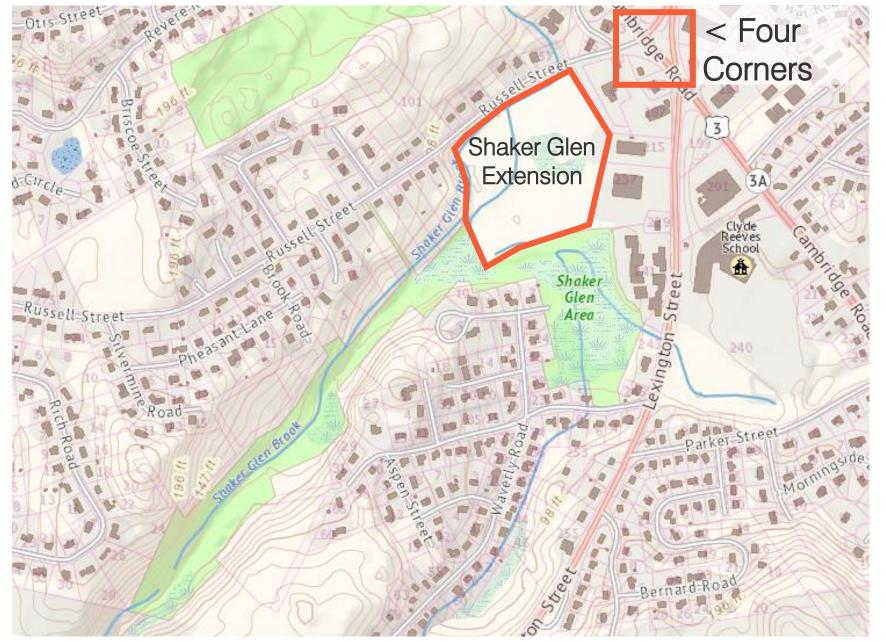


### SHAKER GLEN EXTENSION RESTORATION

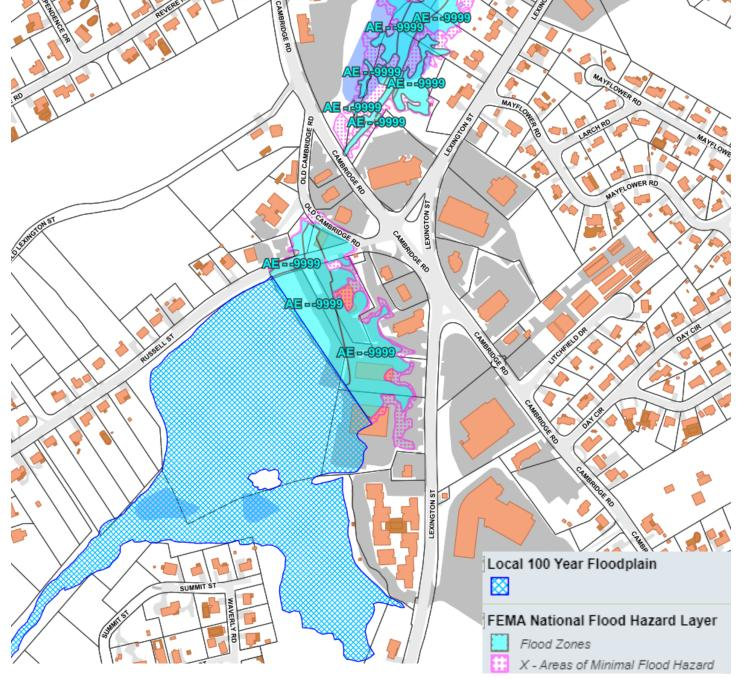


The City of Woburn is restoring a 12-acre parcel, the "Shaker Glen Extension," adjacent to the Shaker Glen Conservation Area\*. The restoration will enhance the ecological value of property, clean up decades of debris, increase flood storage, and mitigate flooding from stormwater during heavy rain in the Four Corners area.





Project Area (MassGIS, Oliver with edits by Weston & Sampson)



Historic Flood Zones (City of Woburn, Maps Online)









Images of Flooding at Four Corners in 2017

# **EXISTING SITE CONDITIONS**







# **EXISTING SITE CONDITIONS**







### **DESIGN METRICS**











### 12 ACRES

Of restored conservation area with realigned stream, created wetlands and 33,000 CY of flood storage

### 1500 Linear Feet

Of improved stream alignment and 3,000 linear feet of enhanced stream bank

### **EDUCATIONAL SPACES**

Opportunity for outdoor education space and just under 3,000 linear feet of accessible walking paths

75,000 FT<sup>2</sup>

Of debris removal and site restoration

**200,000 FT**<sup>2</sup>

Of created wetland habitat



### PROJECT COMPONENTS



WETLAND DELINEATION
AND STREAM
GEOMORPHOLOGY
SURVEY



STORMWATER AND RESILIENCY FLOODING MODELING





### SITE DESIGN



#### **Views of the Proposed Design**









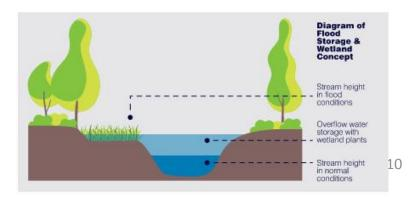




Wiew from the outlook, facing the wetland creation and restoration areas

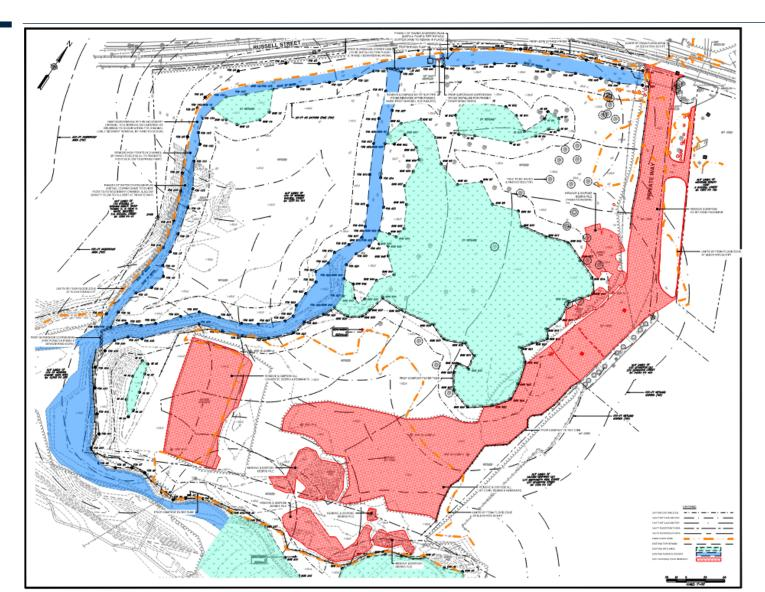




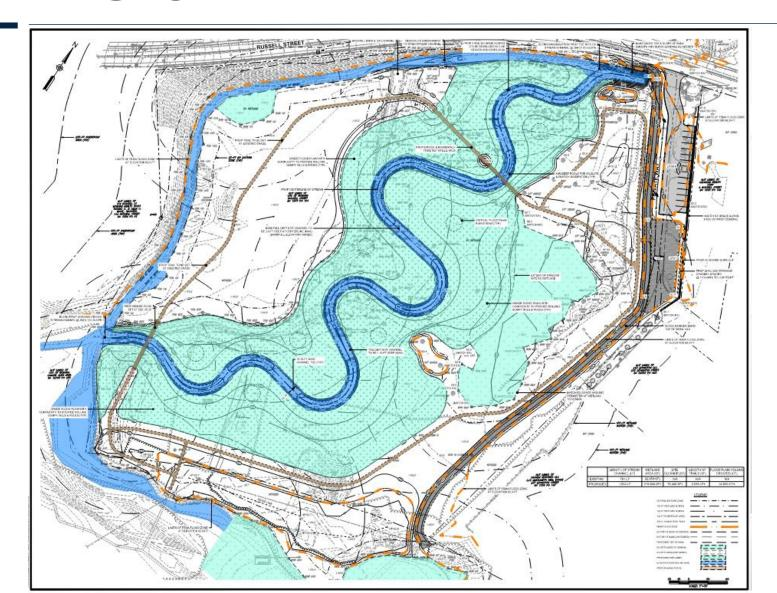




## SITE DESIGN



## SITE DESIGN



### RELATED REGIONAL PROJECTS

MVP Action Grant to restore Horn Pond Brook

Natural Resource Damage (NRD Fund)

 Fish Passageway at Horn Pond



### **NEXT STEPS**



#### FINALIZE RESTORATION DESIGN

**SUBMIT PERMIT APPLICATIONS** 

**CONSTRUCTION** 

#### **STAY CONNECTED**

- Check website for updates
- Submit questions and comments



# THANK YOU



